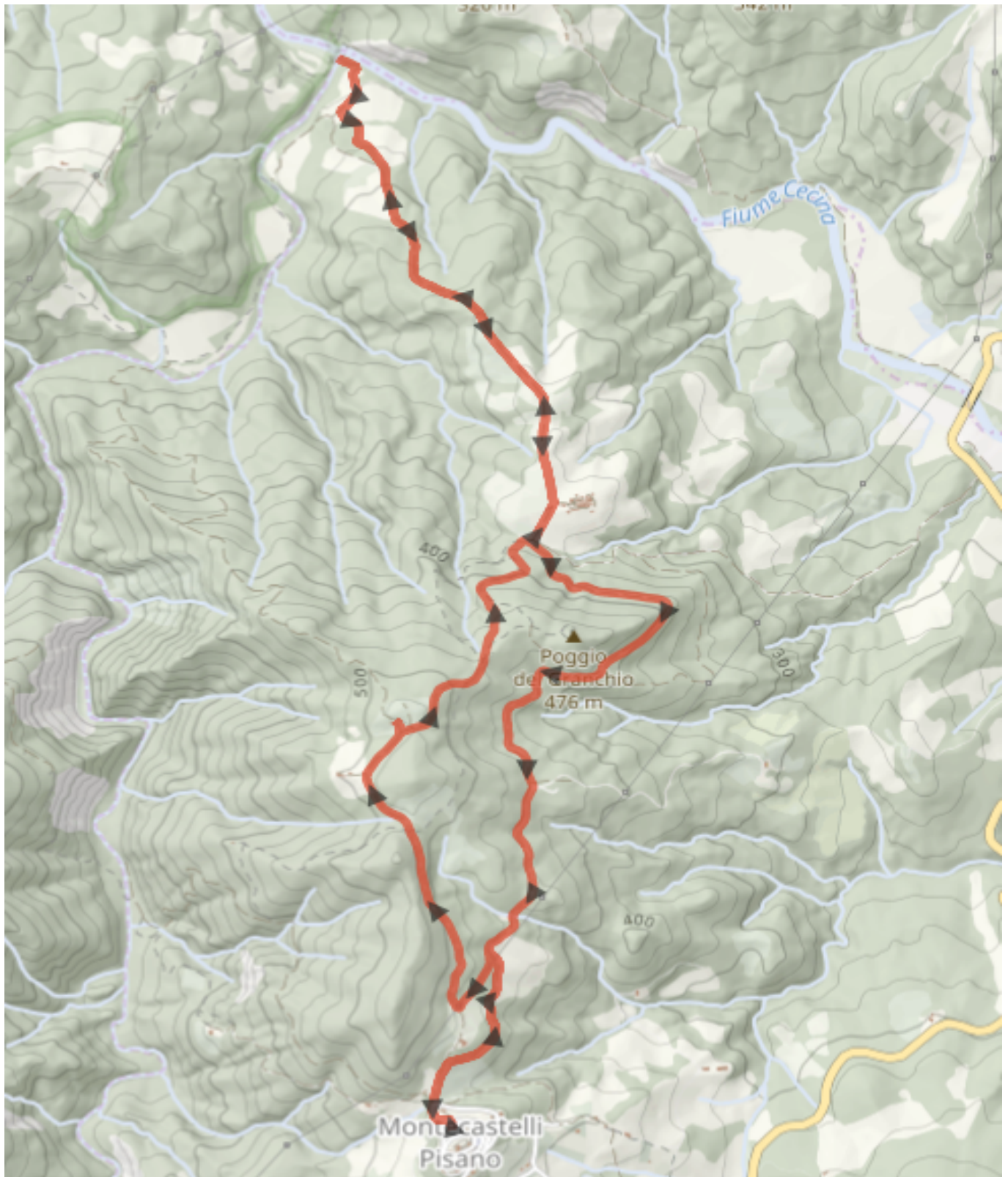


C7 Cerbaiola






View the interactive map:
<https://maps.valdicecinaoutdoor.it/>

Map data:
© OpenStreetMap Contributors

Made by
Webmapp.it

C7 Cerbaiola



Type: Hiking | Difficulty: T |  341 m |  353 m |  11 km

Località di partenza e arrivo: -

This trail winds its way through the Montecastelli area. It is mostly composed by a loop, the upper branch of which reached the extraordinarily panoramic viewpoint of Poggio Granchio. Once you have reached the hamlet of Cerbaiola, 2 km further on you will find the confluence of the Cecina and Pavone rivers.